



# ANEW LIFESTYLE AWAITS YOU

# INFRASTRUCTURE & UTILITY SERVICES



GATED COMPLEX



GOVT. ELECTRICITY
SUPPLY



PUBLIC UTILITIES



ENVIRONMENTAL SUSTAINABILITY



COMPOUND WALL ROUND
THE SITE



24/7 SECURITY WITH CCTV SURVEILLANCE



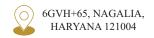
WASTE MANAGEMENT



INTERNAL ROAD 40 FOOT AND 30 FOOT







# DA FORESTE SITE LAYOUT PLAN



AREA STATEMENT TOTAL LAND AREA=509473.979 sq.ft.=56608.21 SQ.YDS. ROAD AREA=125498.133 sq.ft.=13944.237 SQ.YDS. TOTAL PLOT AREA=383975.846 sq.ft.=42663.98 SQ.YDS.

• This is not accurate measurement, only ground measurement is valid for registry.



### OLYMPIC CITY: 2036 OLYMPIC SITE LAYOUT PLAN

THE OPENING CEREMONY OF THE 2036 OLYMPICS WAS A BREATHTAKING SPECTACLE, SHOWCASING INDIA'S RICH CULTURAL HERITAGE AND IT'S UNITY IN DIVERSITY. TRADITIONAL DANCE PERFORMANCES, MESMERIZING LIGHT SHOWS, AND A PARADE OF NATIONS FILLED THE STADIUM WITH ENERGY AND EXCITEMENT. THE HIGHLIGHT OF THE EVENING WAS THE LIGHTING OF THE OLYMPIC FLAME, SYMBOLIZING THE SPIRIT OF SPORTSMANSHIP AND THE COMING TOGETHER OF NATIONS.



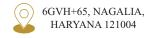


### NOIDA INTERNATIONAL AIRPORT

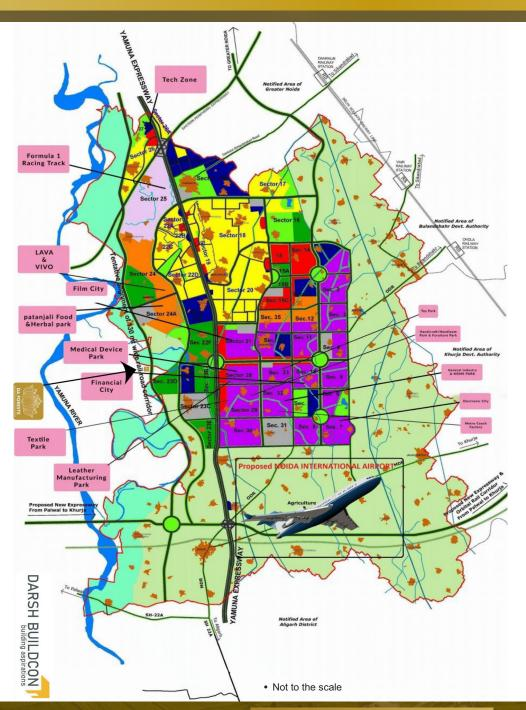
THE NOIDA INTERNATIONAL AIRPORT IN JEWAR, NEAR GREATER NOIDA, IS POISED TO BE INDIA'S LARGEST AIRPORT, EASING PRESSURE ON DELHI'S INDIRA GANDHI AIRPORT. SET TO OPEN IN 2024, IT WILL ENHANCE REGIONAL CONNECTIVITY AND ECONOMIC GROWTH WITH INTEGRATED CARGO FACILITIES AND LOGISTICS HUBS, TRANSFORMING THE DELHI-NCR INFRASTRUCTURE LANDSCAPE.







# YEIDA MASTER PLAN





## **KEY DISTANCE**



FILMCITY (5 MIN)







MINDUSTRIAL HUB (5 MIN)





A BALABHAGARH - JEWAR EXPRESSWAY (7 MIN)





